

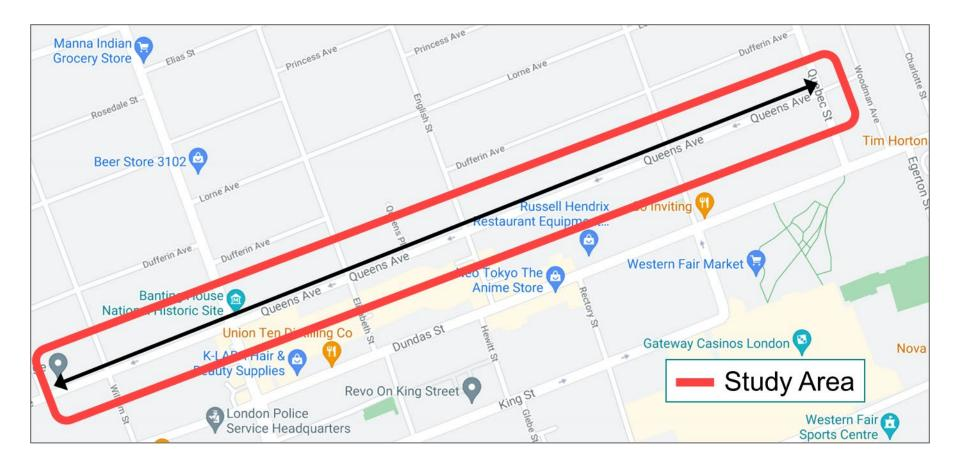
Queens Avenue Road Resurfacing & Cycling Improvements Project



- Cycling Advisory Committee Meeting
 - **B** Online Meeting
 - February 16, 2022



Project Limits



2



Project Objectives

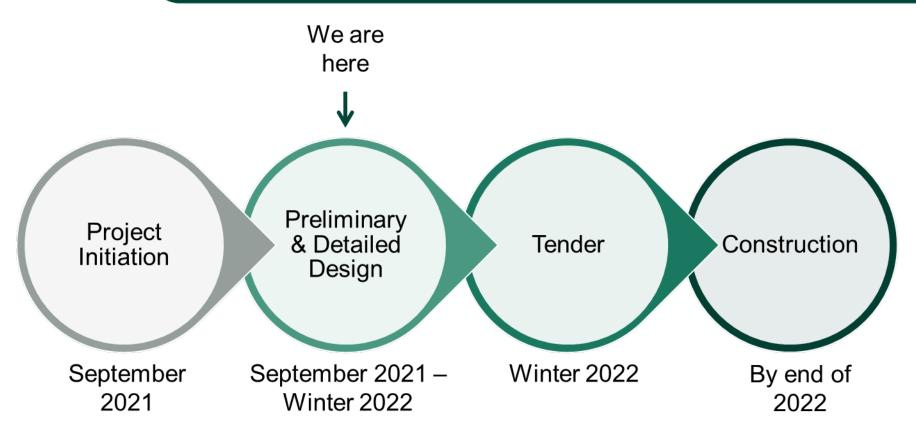
Upgrade and expand the cycling
 network through rapid implementation
 projects

Incorporate a complete streets approach to address speeding and safety concerns

Coordinate cycling improvements with road resurfacing



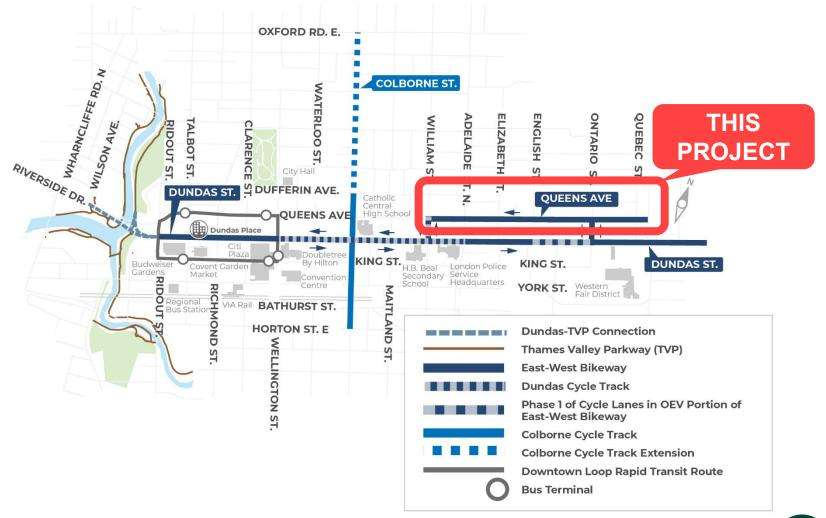
Project Timelines



Public & Stakeholder Consultation

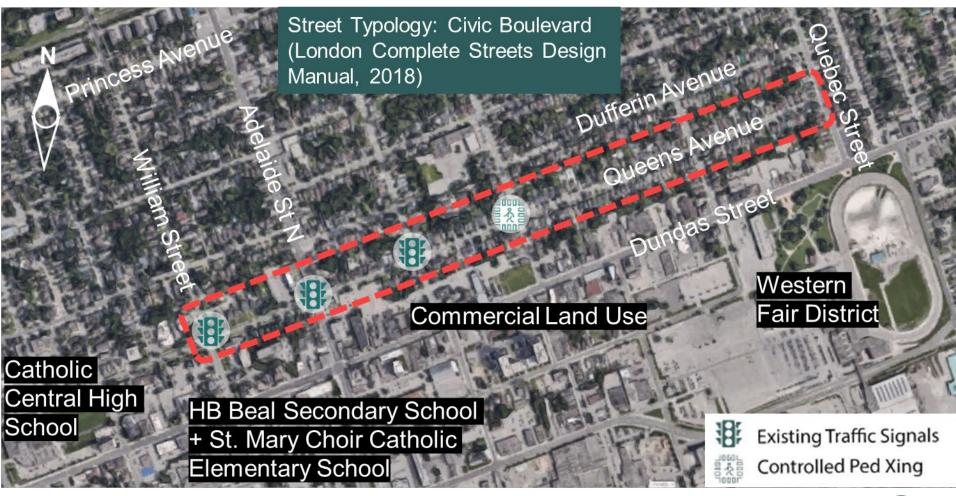


Network Planning Context: Core Cycling Projects





Corridor Context: Queens Avenue





Typical Conditions

Quebec Street to Elizabeth Street

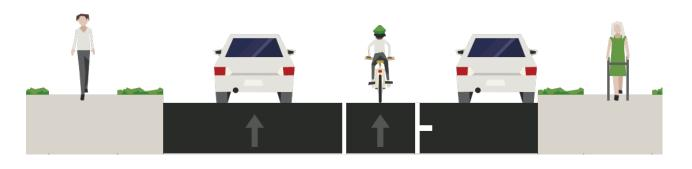


Elizabeth Street to William Street

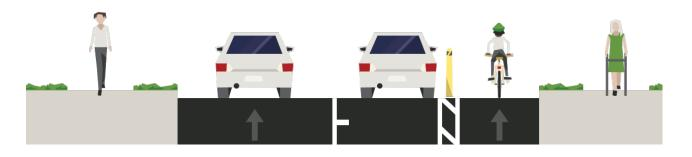




Typical Cross-Section: Quebec Street to Elizabeth Street



Existing Conditions:
One wide travel
lane and narrow
painted bike lane
One wide parking
lane



Proposed Conditions:
Narrower travel lane
Parking lane
Parking protected
bike lane





Typical Cross-Section: Quebec Street to Elizabeth Street (at Curb Extensions)



Existing Conditions:

- One wide travel lane
- Narrow buffered
- bike lane
- ► No parking lane due to curb extension

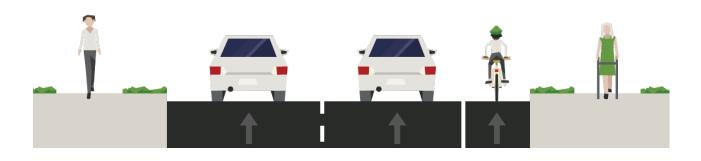


Proposed Conditions:

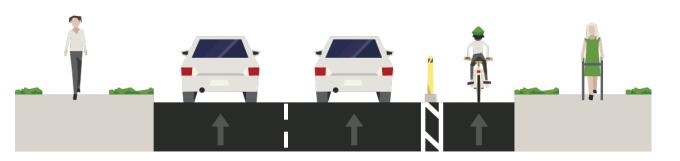
- Narrower travel lane
- Wider buffered bike lane
- ►No parking lane due to curb extension



Typical Cross-Section: Elizabeth Street to William Street



Existing Conditions:
Two wide travel
lanes
Conventional bike
lane



Proposed Conditions:
Narrower travel
lanes
Protected bike lane





Project Benefits

Roadside conditions improve for pedestrians as traffic is calmed. Parking lane and wider bike lane create a wider buffer between motor vehicle traffic and sidewalks.

Painted buffer and location of parking lane reduces risk of cyclists and motorist conflicts (i.e. dooring)

Enhanced cycling facilities provide a more comfortable environment for people who would like to cycle

Resurfacing improves road surface for all users





Ρ

2 h AM-6 PM

MON-FRI

Parking Impacts

On-street parking will be formalized where it exists today; 2-hour maximum restrictions will be retained (north side)

> Existing on-street parking spaces with appropriate space between adjacent driveways will be marked, resulting in ~39 spaces.





Construction Impacts

- Project will be coordinated with nearby construction activities
- Options for cyclist detours during construction under review





Next Steps

After this meeting, we will:

- Review comments and suggestions from the Cycling Advisory Committee
- Host a public meeting (March 2022)
- Finalize detailed design plans (March 2022)
- Initiate construction in late Spring 2022 (City of London to provide preconstruction letter ahead of construction)

Stay Connected:

We will provide updates on project progress via the Get Involved Page





Thank you! Questions?





Daniel Hall, P.Eng. Program Manager, Active Transportation Tel: 519-661-CITY ext. 4255 Email: dhall@london.ca

Sandra Hayman, P.Eng. Consultant Project Manager Tel: 519-472-7328 ext. 63003 Email: shayman@ibigroup.com

IBI