5TH REPORT OF THE

TRANSPORTATION ADVISORY COMMITTEE

Meeting held on October 6, 2015, commencing at 12:15 PM, in Committee Room #5, Second Floor, London City Hall.

PRESENT: A. Stratton (Chair), S. Brooks, G. Debbert, A. Farahi, S. Greenly, J. Kennedy, H. Ketelaars, J. Kostyniuk, L. Norman, J. Peccia and A. Penney and B. Mercier (Secretary).

ABSENT: T. Siddique.

ALSO PRESENT: M. Elmadhoon, T. MacBeth, D. MacRae, L. Perkins, and A. Wilson.

I. CALL TO ORDER

1. Disclosures of Pecuniary Interest

That it **BE NOTED** that no pecuniary interests were disclosed.

II. SCHEDULED ITEMS

2. London ON Bikes

That the proposed London ON Bikes Program process **BE ENDORSED**; it being noted that the Transportation Advisory Committee received the <u>attached</u> presentation from D. MacRae, Division Manager, Transportation Planning and Design, with respect to this matter.

3. Active and Safe Routes to School

That the proposed policies, as outlined in the presentation appended to the Transportation Advisory Committee (TAC) October 6, 2015 agenda, that allow children to safely walk to school, **BE SUPPORTED**; it being noted that the TAC heard a verbal presentation from E. Van Kesteren, Public Health Nurse, Middlesex-London Health Unit, with respect to this matter.

III. CONSENT ITEMS

4. 4th Report of the Transportation Advisory Committee

That it **BE NOTED** that the 4th Report of the Transportation Advisory Committee from its meeting held on September 1, 2015, was received.

5. 1284 Sunningdale Road West and the northerly portion of 1139 Fanshawe Park Road West

That it **BE NOTED** that the Notice dated August 26, 2015, from C. Smith, Senior Planner, with respect to the application submitted by Auburn Developments relating to the properties located at 1284 Sunningdale Road West and the northerly portion of 1139 Fanshawe Park Road West, was received.

IV. SUB-COMMITTEES & WORKING GROUPS

None.

V. ITEMS FOR DISCUSSION

None.


VI. DEFERRED MATTERS/ADDITIONAL BUSINESS

None.

VII. ADJOURNMENT

The meeting adjourned at 1:35 PM.

NEXT MEETING DATE: November 3, 2015



Presentation outline

- 1. Why develop the plan?
- 2. Where are we now & what have we done?
- 3. How are we gathering input?
- 4. What have we heard?
- 5. Developing the cycling network
 - a) The process
 - b) Existing conditions
 - c) Selecting the routes
 - d) Candidate routes
 - e) Field investigation
 - f) Selecting the facilities
- 6. What could facilities look like?
- 7. Next steps

London ON Bikes - City of London Cycling Master Plan | TAC | October 6, 2015

1. Why develop the plan?

- 2. Where are we now & what have we done?
- 3. How are we gathering input?
- 4. What have we heard?
- 5. Developing the cycling network
 - a) The process
 - b) Existing conditions
 - c) Selecting the routes
 - d) Candidate routes
 - e) Field investigation
 - f) Selecting the facilities
- 6. What could facilities look like?
- 7. Next steps

London ON Bikes - City of London Cycling Master Plan | TAC | October 6, 2015

3

Why develop the plan?

- 1 2005 Bicycle Master Plan requires comprehensive update
- 2 Provide connected, comfortable and safe facilities to increase use
- 3 Maximize environmental, health and social benefits
- 4 Identify implementation priorities
- 5 Build upon the programs and initiatives to increase awareness



We are designing different routes for a range of different users but are focused on designing routes for those that are interested but concerned and enthused and confident

London ON Bikes - City of London Cycling Master Plan | TAC | October 6, 2015

- 1. Why develop the plan?
- 2. Where are we now & what have we done?
- 3. How are we gathering input?
- 4. What have we heard?
- 5. Developing the cycling network
 - a) The process
 - b) Existing conditions
 - c) Selecting the routes
 - d) Candidate routes
 - e) Field investigation
 - Selecting the facilities
- 6. What could facilities look like?
- 7. Next steps

London ON Bikes - City of London Cycling Master Plan | TAC | October 6, 2015

5

<u>Where are we now?</u>

PHASE



Project initiation

- · Develop master plan vision
- Prepare consultation
- strategy Best practices review

PHASE



Process. policies & infrastructure

- · Review existing conditions
- Identify potential improvements

PHASE



Network implementation

- Prioritize improvements by
- Determine implementation process

PHASE



Documenting & launching

- · Develop master plan
- Present to Council
- and committee Develop final report

CONSULT

- Project webpage and promotional materials
- TAC Meeting
- Cycling advisory committee meeting
- London Cycle Link Newsletter #1

CONSULT

- · Public information centre #1
- Working group
- sessions Public events &
- outreach Web updates

CONSULT

- Workshop sessions Public information
- centre #2 TAC meeting #2
- Cycling Advisory Committee meeting #2
- MetroQuest
- Web updates

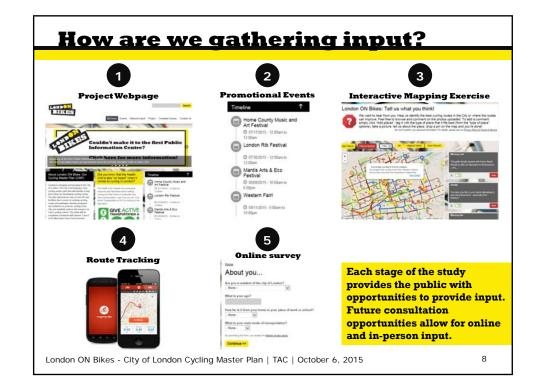
CONSULT

- Workshop sessions Web updates
- Committee
- presentation
- Council presentation

London ON Bikes - City of London Cycling Master Plan | TAC | October 6, 2015

- 1. Why develop the plan?
- 2. Where are we now & what have we done?
- 3. How are we gathering input?
- 4. What have we heard?
- 5. Developing the cycling network
 - a) The process
 - b) Existing conditions
 - c) Selecting the routes
 - d) Candidate routes
 - e) Field investigation
 - f) Selecting the facilities
- 6. What could facilities look like?
- 7. Next steps

London ON Bikes - City of London Cycling Master Plan | TAC | October 6, 2015

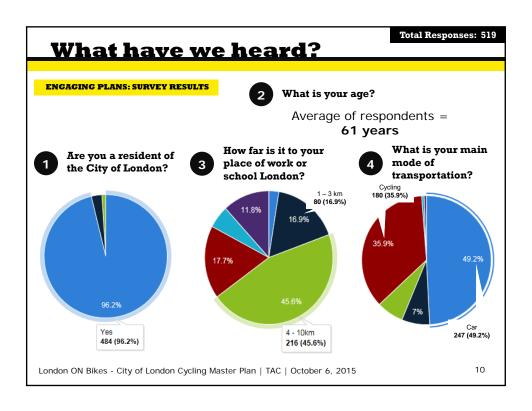


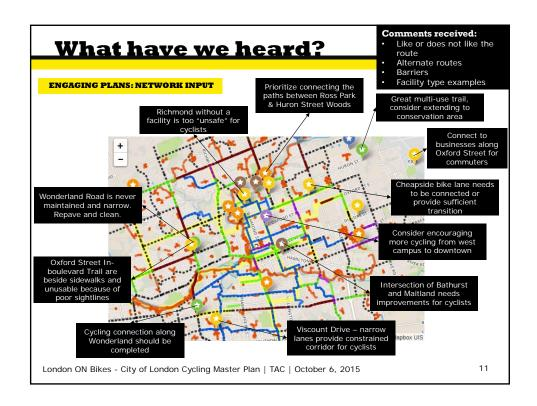
- 1. Why develop the plan?
- 2. Where are we now & what have we done?
- 3. How are we gathering input?

4. What have we heard?

- 5. Developing the cycling network
 - a) The process
 - b) Existing conditions
 - c) Selecting the routes
 - d) Candidate routes
 - e) Field investigation
 - f) Selecting the facilities
- 6. What could facilities look like?
- 7. Next steps

London ON Bikes - City of London Cycling Master Plan | TAC | October 6, 2015







ENGAGING PLANS: OPEN QUESTIONS



What are the top 3 barriers to cycling in London?

Maintenance Not enough separation

Disconnected facilities
Inconsistent facilities
Number of cyclists on the road

Enforcement

Seasonal Cycling options Cycling **amenities** e.g. parking Conflict of utilities and facilities

Education for cyclists and motorists

2

What are your top 3 locations to cycle in the City?

Neighbourhoods

TVP

Around the University **Kiwanis Park**

Multi-use paths along roads

White Oaks

Westmount and Old South

Roads with **Bike Lanes**

Fanshawe Lake Low Volume Roads

London ON Bikes - City of London Cycling Master Plan | TAC | October 6, 2015

What have we heard?

PUBLIC INPUT CENTRE #1

What do kids think of cycling? (Woodland Heights)



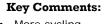
Gathering on the Green





Dundas Street Festival

Bicycle Festival



- More cycling facilities downtown
- Safety
- Connectivity
- Connect parks and open spaces
- End of trip facilities
- Conflicts between pedestrians and cyclists on TVP
- On-road alternatives that have separation
- Design for transition points

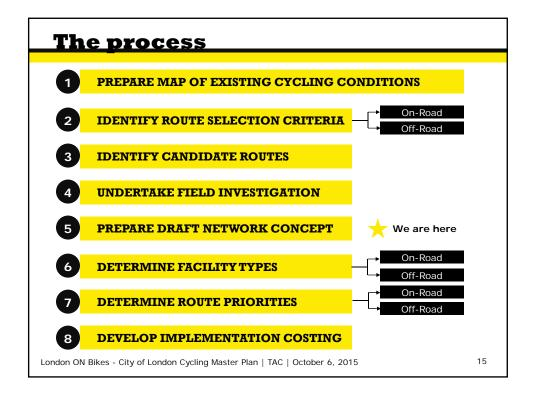
London ON Bikes - City of London Cycling Master Plan | TAC | October 6, 2015

- 1. Why develop the plan?
- 2. Where are we now & what have we done?
- 3. How are we gathering input?
- 4. What have we heard?

5. Developing the cycling network

- a) The process
- b) Existing conditions
- c) Selecting the routes
- d) Candidate routes
- e) Field investigation
- f) Selecting the facilities
- 6. What could facilities look like?
- 7. Next steps

London ON Bikes - City of London Cycling Master Plan | TAC | October 6, 2015





Selecting the routes

- Developed based on the criteria identified in the 2005 Bicycle Master Plan & the London Plan as well as other planning / policy documents.
- No pathways are planned through ESAs.
- Further defined by project objectives and key principles
- Application and interpretation vary for the on- and off-road system

Accessibility & **Environmental** Connectivity **Potential Use** protection **Environmental** Consideration of Safety & comfort sustainability future use Attractiveness or **Tourism** Cost aesthetics

London ON Bikes - City of London Cycling Master Plan | TAC | October 6, 2015

<u>Identifying candidate routes</u>

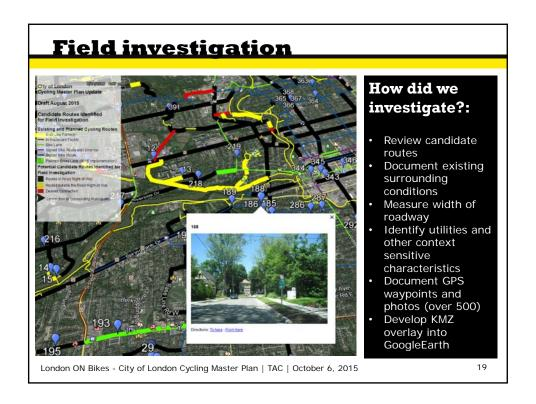
Selecting candidate routes:

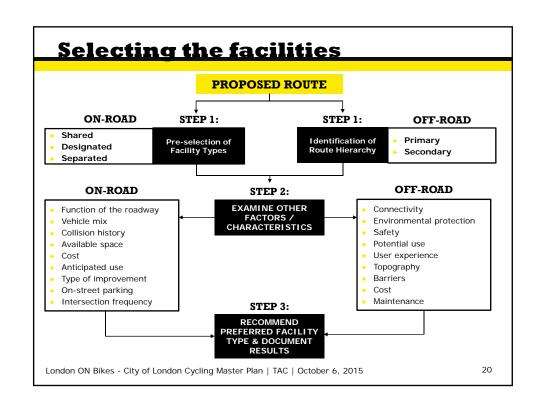
- Missing links in the system / gaps in the network
- Direct north / south and east / west connections
- Urban and rural linkages
- Connections to surrounding municipalities
- Points of transition between on and off-road routes

How to read the map:



London ON Bikes - City of London Cycling Master Plan | TAC | October 6, 2015





- 1. Why develop the plan?
- 2. Where are we now & what have we done?
- 3. How are we gathering input?
- 4. What have we heard?
- 5. Developing the cycling network
 - a) The process
 - b) Existing conditions
 - c) Selecting the routes
 - d) Candidate routes
 - e) Field investigationf) Selecting the facilities

6. What could facilities look like?

7. Next steps

London ON Bikes - City of London Cycling Master Plan | TAC | October 6, 2015

21

What could facilities look like? **SHARED SPACE Existing** Generally Low Volume & **Proposed** Low Speed **DESIGNATED SPACE** SEPARATED FACILITIES (on & off-road) Generally High Volume & **High Speed** London ON Bikes - City of London Cycling Master Plan | TAC | October 6, 2015 22

- 1. Why develop the plan?
- 2. Where are we now & what have we done?
- 3. How are we gathering input?
- 4. What have we heard?
- 5. Developing the cycling network
 - a) The process
 - b) Existing conditions
 - c) Selecting the routes
 - d) Candidate routes
 - e) Field investigation
 - f) Selecting the facilities
- 6. What could facilities look like?

7. Next steps

London ON Bikes - City of London Cycling Master Plan | TAC | October 6, 2015

23

What's next?

- Refine potential facility types and select draft facility types
- Undertake PIC #2
- ► Initiate MetroQuest Consultation Tool
- Refine proposed facility types
- Identify potential phasing, priorities & costing









London ON Bikes - City of London Cycling Master Plan | TAC | October 6, 2015